

APPENDIX H –Coffs Harbour LEP 2013 (draft Amendment No. X)





Coffs Harbour Local Environmental Plan 2013 (Amendment No x)

under the

Environmental Planning and Assessment Act 1979

I, the Minister for Planning and Infrastructure, make the following local environmental plan under the *Environmental Planning and Assessment Act 1979*.

х

As delegate for the Minister for Planning and Infrastructure





Coffs Harbour Local Environmental Plan 2013 (Amendment No x)

under the Environmental Planning and Assessment Act 1979

1. Name of Plan

This Plan is Coffs Harbour Local Environmental Plan 2013 (Amendment No x).

2. Commencement

This Plan commences on the day on which it is published on the NSW legislation website.

3. Land to which Plan applies

This Plan applies to the land shown on the Land Application Map No. X

4. Maps

Each map adopted by Coffs Harbour Local Environmental Plan 2013 that is specified in Column 1 of the following Table is declared by this Plan to be amended or replaced, as the case requires, by the map specified opposite in Column 2 of the Table as approved by the Minister on the making of this Plan.

Column 1	Column 2
Name of map being amended or replaced	Name of amending or replacement map
Coffs Harbour Local Environmental Plan 2013 Land Zoning Map (LZN_00X)	Coffs Harbour Local Environmental Plan 2013 Land Zoning Map (LZN_00X)
Coffs Harbour Local Environmental Plan 2013 Lot Size Map (LSZ_00X)	Coffs Harbour Local Environmental Plan 2013 Lot Size Map (LSZ_00X)
Coffs Harbour Local Environmental Plan 2013 Height of Buildings Map (HOB_00X)	Coffs Harbour Local Environmental Plan 2013 Height of Buildings Map (HOB_00X)
Coffs Harbour Local Environmental Plan 2013	Coffs Harbour Local Environmental Plan 2013
Terrestrial Biodiversity Map, Drinking Water Catchment Map, Riparian Lands and Watercourses Map (CL2_00X)	Terrestrial Biodiversity Map, Drinking Water Catchment Map, Riparian Lands and Watercourses Map (CL2_00X)





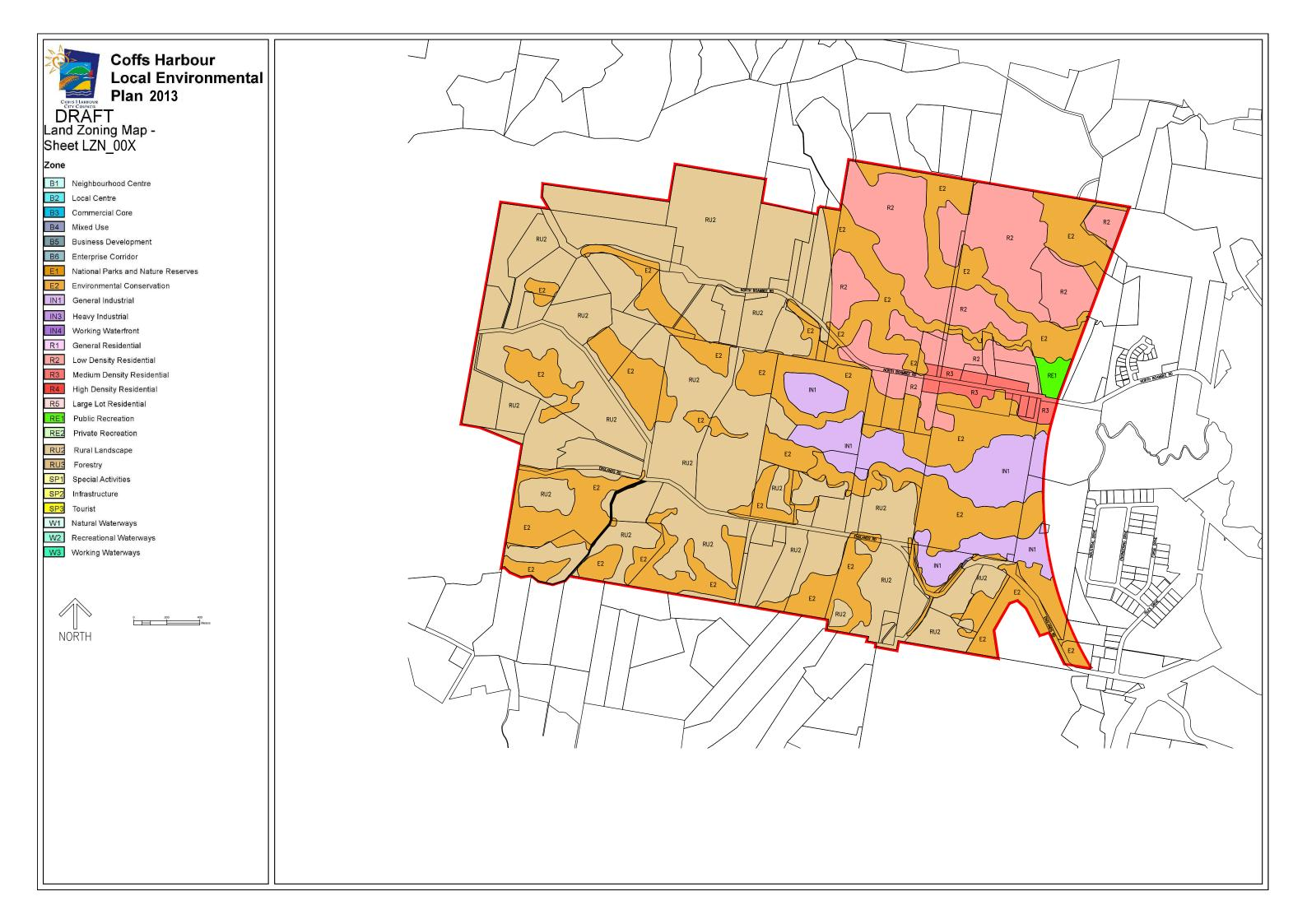
FIGURES:

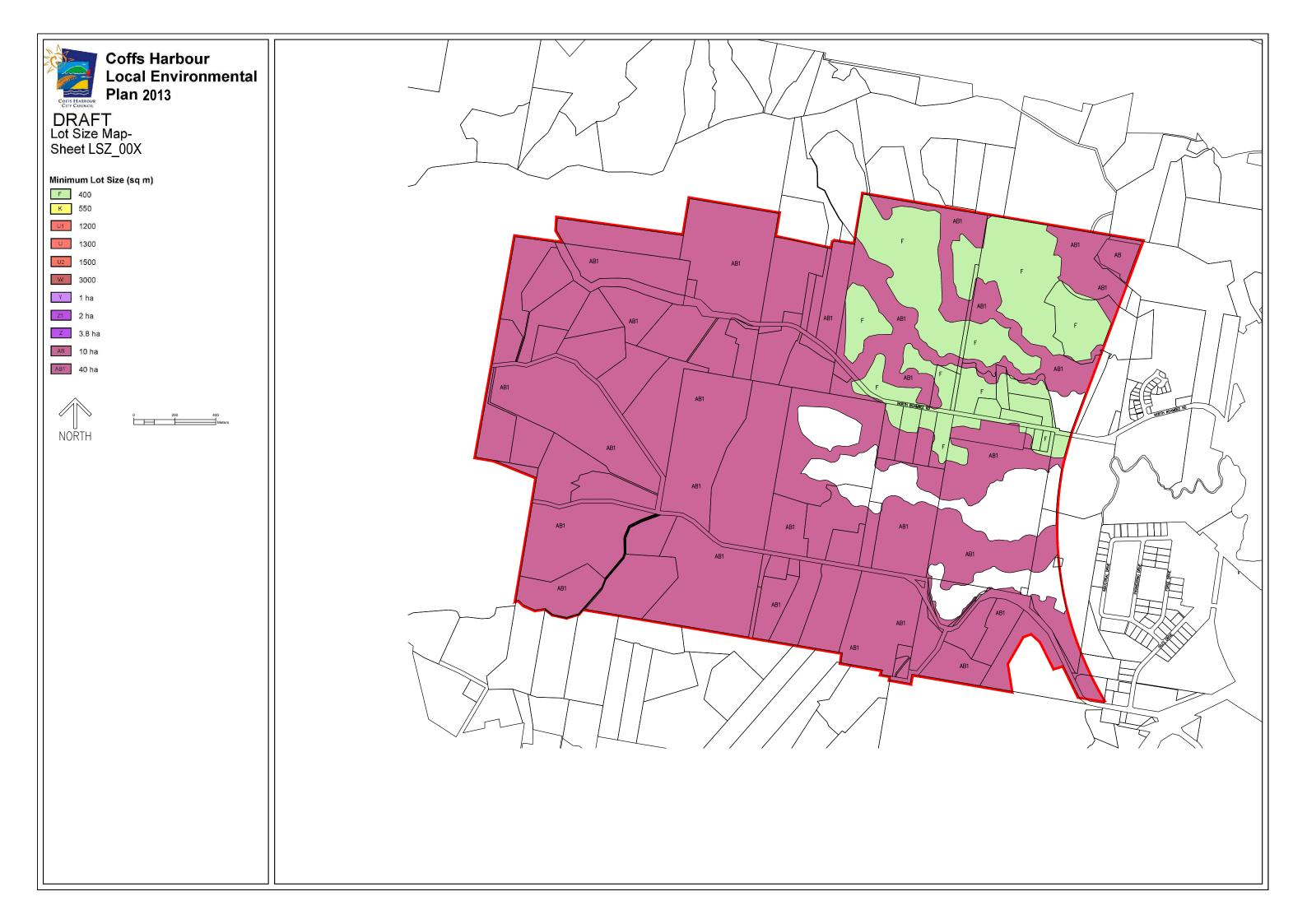
DRAFT LAND ZONING MAP

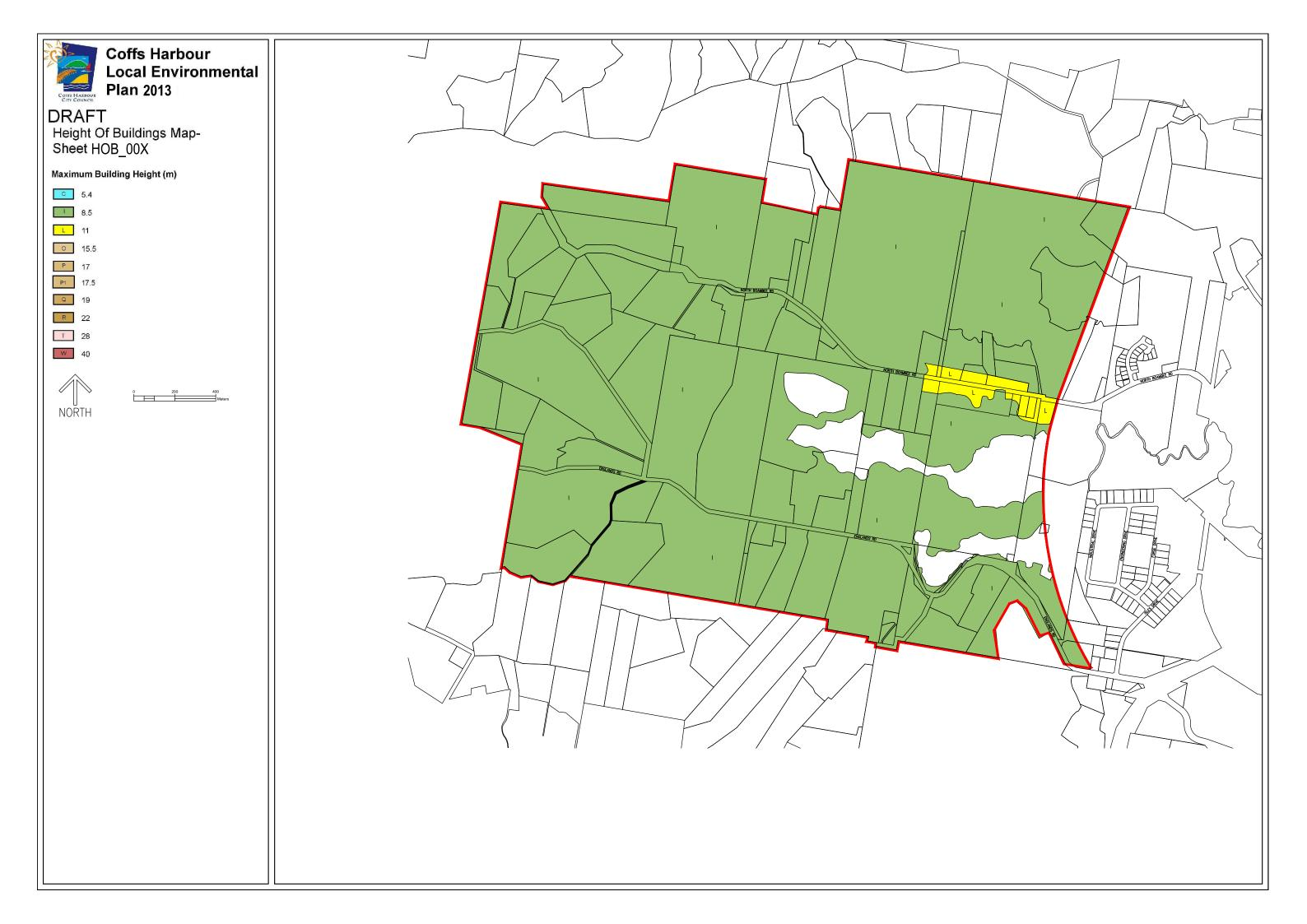
DRAFT LOT SIZE MAP

DRAFT HEIGHT OF BUILDING MAP

DRAFT TERRESTRIAL BIODIVERSITY MAP, DRINKING WATER CATCHMENT MAP, RIPARIAN LANDS AND WATERCOURSES MAP









Coffs Harbour Local Environmental Plan 2013

Terrestrial Biodiversity Map -Drinking Water Catchment Map -Riparian Lands and Watercourses Map -Sheet CL2_00XX

